ARCHITECTURE IN VIRGINIA (AIV)

THE CLERESTORY DWELLINGS OF SOUTHEASTERN VIRGINIA UNIVERSITY OF VIRGINIA

Elizabeth P. Hoge

Archives/Research Library
Virginia Department of
Historic Resources
Richmond, Virginia 23219

under the direction of K. Edward Lay

Professor of Architecture, University of Virginia

School of Architecture, University of Virginia

Charlottesville, Virginia

Spring 1992

Prepared by

Elizabeth P. Hoge

Graduate Student in Planning

University of Virginia

BA Historic Preservation, Mary Washington College

No portion of this publication may be reproduced in any way without the written permission of Professor K. Edward Lay

ABSTRACT

A vernacular architectural feature, commonly known as the clerestory, is indicative of a four county region in southeastern Virginia. The domestic dwellings incorporating this feature are identifiable by either a clerestory dormer window, or by a half story constructed as a clerestory. The clerestory dwellings appear to have been built c. 1820 through c. 1850. There are fourteen recorded examples of this house type in the counties of Surry, Isle of Wight, Nansemond (now City of Suffolk), and Southampton. To date, research has indicated the clerestory dwelling is confined to these counties. Of the fourteen previously recorded, all but two survive. An inventory of the fourteen, along with eight other dwellings in the area thought to have been influenced by clerestory construction is included in this report.

The clerestory dwellings were probably built by one or two builders who lived in the area. The use of a clerestory as a half story may have origins in New England which, during this period, was building cotton textile mills at a rapid rate. The single dominant feature of the cotton mills of New England was the trapdoor monitors and clerestories, utilized for lighting the upper floors. Cotton was being grown in southeast Virginia for shipment to New England between 1820 and 1850. In fact, the highest yields of production came from three of the four counties containing clerestory houses. Therefore, it is anticipated that future research may reveal a builder or builders with direct connections to the cotton industry of New England, or a connection to the utility of clerestories as demonstrated in New England.

Acknowledgments

Special thanks to Michael Lipford and Antony Opperman for assistance in the field. Appreciation also extended to the following owners of clerestory houses: Mrs. Virginia Faison, Mr. Marshall Seward, Mrs. Marie Wilson, Ed and Caroline Bickham, and Mr. James Beale.

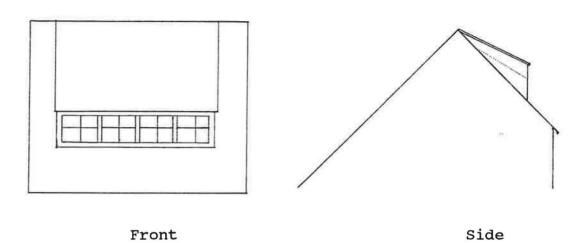
TABLE OF CONTENTS

Introduction1
Clerestory Dormer Houses4
Clerestory Houses
Variations of the Clerestories11
Possible Origins of the Southeast Virginia Clerestory12
Endnotes20
Bibliography22
Inventory of Clerestory Dwellings

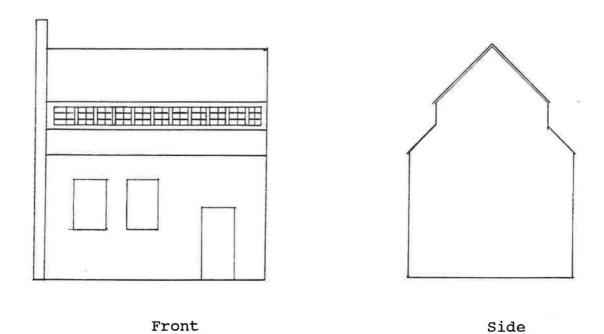
In the southeastern coastal plain of Virginia, there were fourteen dwellings constructed in a four county region with a distinctive architectural feature that distinguishes them from other vernacular domestic dwellings in Virginia and possibly the United States. Constructed between 1820 and 1850, this feature, known as a clearstory or clerestory (1), was constructed to define a half story for small and moderately sized farm dwellings in the counties of Surry, Isle of Wight, Southampton, and Nansemond (now City of Suffolk). The clerestory was fabricated in one of two ways (Figure 1). The more prevalent, with nine examples, is the clerestory dormer which consists of an extended shed dormer with consecutive windows. The other, with five examples, is the clerestory house in which the half story is constructed as a clerestory.

Most of these structures were recorded in the late 1970s, either by the Virginia Historic Landmarks Commission or in the local history and pictorial books. The Virginia clerestories have not been studied as a collection, nor have any had the benefit of comprehensive individual research. Therefore, the scope of this study was to accomplish the following: define the geographic range in Virginia, establish the period during which they were built, identify

CLERESTORY DORMER



CLERESTORY HOUSE



similarities and variations in construction techniques, develop a probable theory or theories regarding the origin and influence of the clerestory, and compile an inventory of all identified examples. Research methods included review of the Department of Historic Resources architectural inventory, interviews with several architectural historians knowledgeable in Virginia's vernacular architecture, review of secondary resources, interviews with property owners, and review of primary documents such as deeds, plats, historic maps and land tax records. Field work included photographic documentation, sketches of the houses, and measurements of the windows when accessible. Unfortunately, the scope of this project did not allow for an in depth search for a builder or builders associated with this dwelling type; however, future research efforts will focus on identifying builders.

With the one exception, the clerestories are located in a tightly defined geographic band that is bounded on the west by western Surry County, the east by western Nansemond County, the north by the James River, and the south by the Blackwater River (see map on back page). The one exception, the Beale House (87-102), is located in Southampton County, south of both the Blackwater and Nottoway Rivers and north of the Virginia/North Carolina line. Two main kinds of clerestories are found and have been classified as clerestory houses and clerestory dormer houses. Fourteen

clerestories have been identified along with eight additional dwellings that appear to be a variation of the clerestory dormers and clerestory houses. The variant embodies the framing techniques of the clerestories but did not include a row of continuous windows. The distribution of each of the three types is as follows:

Surry County Clerestory Dormer Clerestory House Variation	3 1 2
Isle of Wight County Clerestory Dormer Clerestory House Variation	6 2 4
City of Suffolk Clerestory Dormer Clerestory House Variation	0 1 1
Southampton County Clerestory Dormer Clerestory House Variation	0 1 _1
Total	22

Architectural evidence combined with primary document research indicates that the period during which the clerestories were constructed ranges from 1820 to 1850. The earliest clerestory house appears to be the Beale House (87-102), c.1820, in Southampton County which is also the one that is geographically removed from the others. Elmshade (90-7) and Floods (90-10), both located in Surry County at the northwest limit of clerestory range, appear to be the

earliest clerestory dormers with dates of c.1820. The Seward House (90-5), a clerestory house in Surry County, may be the latest with a date of c.1850. The remainder date from 1830 to 1840.

The clerestory houses and the clerestory dormer houses share many general characteristics. They are all frame, clad with weatherboard, and constructed on a brick foundation or brick piers. Without exception, each has one or more brick exterior end chimneys constructed in three, five, or seven-course American-bond. They all have gable roofs, some with a shed or salt-box type extension on the rear. None of the structures exemplify exceptional craftsmanship, although there is evidence in several that the builder or builders made attempts to incorporate current stylistic trends in woodwork and detailing. Floor plans consist of one-room, one-room with shed addition, hall-parlor, and a 2/3 Georgian-plan. Although sharing many similarities, observers can easily distinguish clerestory houses from clerestory dormer houses.

Clerestory Dormer Houses (Figure 2)

The construction of a clerestory dormer is similar to that of a shed dormer. It is a vertical window opening with flush horizontal boards on the side and a shed roof, located on the slope of a gable roof. It differentiates from the shed dormer by the row of continuous windows and the "hinged" appearance where the main roof ridge and dormer

Figure 2.
Houses with Clerestory Dormers Recorded 1992

Name DHR #	Location	Date	Clerestory Original	No. of Stories	Original Plan	No. of windows	No. of Panes Per Window	Operation	Both Roof Slopes
Elmshade 90-7	Surry	c.1820	possibly	1 1/2	hall- parlor	6 each side	4	fixed	yes
Floods 90-10	Surry	c.1810	no c.1830	1 1/2	one room	5	9	fixed	no
House*	Surry	c.1840	no	1 1/2	one room	5	4	2/2 dble hung sash	no
Jordan House 46-82	Isle of Wight	c.1795	no c.1820 - 1840	1 1/2	hall- parlor	4 original	18 original	? replaced	no
Atkinson - Wells House 46-108	Isle of Wight	c.1795	no c.1842	1 1/2	hall- parlor	8	8	slide sideways	по

^{*} Demolished (Figure 2 continued on next page)

Figure 2 (continued).

Houses with Clerestory Dormers Recorded 1992

Name DHR #	Location	Date	Clerestory Original	No. of Stories	Original Plan	No. of windows	No. of Panes Per Window	Operation	Both Roof Slopes
Carroll's Shop 46-3	Isle of Wight	c.1830	unknown	2 1/2	unknown	5	6	3/3 dble hung sash	no
Joyner- Jordan House 46-15	Isle of Wight	c.1770	no c.1839	1 1/2	unknown	6	4	2/2 dble hung sash	no
Hearn House 46-13	Isle of Wight	c.1840	unknown	2 1/2	unknown	9	4	2/2 dble hung sash	yes
Eley House* 46-11	Isle of Wight	c.1736	no c.1830	1 1/2	hall- parlor	4 - 9 pane 1 - 6 pane	9 6	3/6 top sash fixed	no

^{*} Demolished

roof meet. Also coined the "trapdoor monitor", the clerestory dormer looks as if the entire unit could drop down into the roof much like a trapdoor (Figure 1).

What is interesting about the clerestory dormer is that most are not original features of the dwelling. they are a second or third quarter nineteenth century modification to an earlier house. Floods (90-10) in Surry County, due to its deteriorated state, provided good insight regarding the method of alteration. Constructed as a oneroom, one-story house c. 1810, Floods received its clerestory dormer and shed addition c. 1820. The exterior siding was not replaced when the roof was altered therefore, the original roof line is still visible. When the shed was added, the rear rafters were raised and extended to form a saltbox type roof to cover the shed addition. The front rafters retained the original slope; however, they were cut off where the clerestory roof begins and raised to form the slope of the dormer roof. The dormer windows were supported by new studs mortised into the sill (Figure 3). The windows were fixed in place with decorative beaded mullions on the interior and exterior. The alteration transformed what was probably a small space with limited use into a well lit, full size room.

The clerestory dormer house on Route 618 in Surry
County (90-48), now demolished, is another good example of a
dwelling that was altered to accommodate the clerestory


Floods (90-10), Surry County



Alterations to roof (original roof line indicated)

Source: Virginia Historic Landmarks Commission, 1974

Clerestory Dormer Framing from the Interior



dormer. Last surveyed in 1973 by Bernard Herman, the alteration was described as follows:

"As originally built the principals of the roof were connected through half dove tails by collars on every pair of rafters. When the house was altered for the clerestory addition and a simultaneous catslide extension to the immediate rear of the house, the collars were cut from the principals and the principals themselves were cut, reangled and spliced to frame the clerestory while conversely the rafters were also angled up at a lesser pitch to the rear to take the salt box addition. The most curious feature of this process was not the structure itself, but rather that instead of an entirely new roof, the builders reused as much material as possible." (2) (Figure 4)

This described alteration is very similar to how the alteration was accomplished at Floods. Given the similar rudimentary techniques employed for each along with the close proximity to each other, it seems quite likely the alterations were the work of the same builder.


Two eighteenth century dwellings in Isle of Wight County, less than a mile apart and within sight of one another, had clerestory dormers added in the second quarter nineteenth century. The Joseph Jordan House (46-82) and the Atkinson-Wells House (46-108) were originally constructed as one-story hall-parlor houses. The principal rafters at the Atkinson-Wells House were probably spliced similarly to the house described above with the exception of two rafters that were left in place and are now exposed in the second floor hall. More unusual, after the second floor was plastered the exposed rafters were chamfered (Figure 5).

There are two examples in Isle of Wight County,

Figure 4.

House (90-48) Surry County

Source: Virginia Historic Landmarks Commission 1973






Figure 5.

Atkinson-Wells House (46-08)
Isle of Wight County

Exposed rafters in clerstory dormer, second floor hall

Carrol's Shop (46-3) and the Hearn House (46-13), on which the clerestory dormer is the half story on a two-and-a-half-story house. Carrol's Shop has the dormer on one roof slope, whereas, the Hearn House has a dormer on both roof slopes. The Hearn House stands apart from the others in that the dormer roof does not extend to the ridge; therefore, the trapdoor appearance is not quite as prevalent. It is not known if either of these examples of a clerestory dormer is original.

The clerestory dormers on Elmshade (90-7), in Surry County, may be original. According to earlier survey documentation on this structure, the roof system is standard lapped rafters with collar supports (3). There is no evidence to suggest the original roof system was altered to accommodate the clerestory dormers. There are dormers on both slopes of the gable roof lighting two rooms that are separated by a partition wall that intersects the second window on the north side. It appears as if the windows were originally fixed in place and later had hinges placed on the top exterior part of each window allowing the window to swing out. The interior of the house was not accessible for this study; therefore, early survey data could not be confirmed or expanded upon.

Clerestory Houses (Figure 6)

Of the five clerestory houses documented in this study,

Figure 6.
Clerestory Houses Recorded 1992

Name DHR #	Location	Date	Clerestory Original	No. of Stories	Original Plan	No. of windows	No. of Panes Per Window	Operation	Both Roof Slopes
Seward Farm 90-5	Surry	c.1850	yes	1 1/2	hall- parlor	10 - 6 panes 1 - 4 panes	6	slide sideways	yes
Elmwood 46-52	Isle of Wight	c.1830	yes	1 1/2	one room	7	4	2/2 dble hung sash	no
Edward House 46-107	Isle of Wight	c.1837	yes	1 1/2	one room	5	6	3/3 dble hung sash	yes
Percy-Pitt House	Suffolk	c.1840	no c.1842	1 1/2	2/3 Georgian	9	9	slide sideways	no
Beale House 87-102	Southamp- ton	c.1820	yes	1 1/2	hall- parlor	12	4	2/2 dble hung sash	no

it appears each was consciously constructed in this manner originally. One reason for assuming this is because the construction involves the entire framing system of the second floor, as opposed to just the roof system.

Irrespective of assumptions, none of the examples have evidence that indicates the clerestory is a modification of an original half story. It should also be noted that the clerestory, whether it is constructed on one facade or both, creates a distinctive side profile (Figure 1).

Two of the five have clerestories on both sides of the house. The Seward Farm (90-5) in Surry County is the larger, with a hall-parlor plan and eleven windows on each facade. Similar to Floods (90-10) and Elmshade (90-7) mentioned previously, partition walls on the second floor randomly intersect windows. However conceived, this type of half story construction obviously offers less space than a full second story. The continuous windows, with sills located approximately two feet from the floor, further limit the use of the space in that there is little wall space. In reality, the clerestory dwelling offers its occupants a one-and-a-half story dwelling with usable attic space.

The John Edwards House (46-107) in Isle of Wight County has the clerestory on both elevations as well. It appears that the original clerestory had a one-room plan with a shed addition. The house now includes a two-story addition on one side that appears to date to c. 1840. When added, the

front door was centered on the entire facade and the siding was replaced with beaded weatherboards. There is no evidence of a door in the original clerestory portion; however, one of the present windows may have been a door originally. If there were stairs in the clerestory house, they were removed when the formal stair was built in the hall of the two-story addition.

This plan is almost identical to Elmwood (46-52) located less than a mile from the Edwards House. Elmwood does not have a clerestory on the rear facade, instead the salt box roof extends over the rear shed addition. It too, has a two-story addition on one side with a centered front entrance and a formal stair in the central hall. Identical to the Edwards House, no stair presently exists in the clerestory part of the house. Further investigation into the modifications to the Wilson and Edwards House may reveal some interesting details regarding the original character of these two clerestory dwellings.

The remaining two examples exhibit the highest level of craftsmanship of the fourteen dwellings recorded in this study. The Percy-Pitt House (133-34) in Suffolk was originally a one-story single pile house built on a raised brick basement before 1840 (4). In 1842 it was raised to a clerestory with a 2/3 Georgian-plan. The front facade is a full clerestory and the rear facade has a salt box roof with a clerestory dormer at each end. Also the largest of the

fourteen, with three rooms on the second floor, it works as a full second story. One of the examples of a clerestory house variation is located nearby. The Mills Darden Farm (46-85) in Isle of Wight County, although modified and deteriorated, is similar in plan and proportions.

The Beale House (87-102) in Southampton County was built c. 1820. The clerestory is on the front facade only, with a salt box rear. It appears to have been constructed this way originally as there is no evidence on the exterior or interior indicating a rear shed addition. having the appearance of a half story, the clerestory has two large rooms separated by a partition wall that intersects one of the windows. A Greek Revival I-House was added onto the clerestory house c. 1840 at which time all the woodwork and mantels were replaced in the clerestory This house offers an interesting opportunity for portion. study. Situated close to North Carolina in Sunbeam, Virginia, it is removed from the other clerestories. Second, the craftsmanship exhibits a higher level of sophistication than the others and the entire structure is on a grander scale. It also appears to be one of the earliest examples.

As is the case with most vernacular structures, no two are exactly alike. Each of the fourteen identified sets of clerestory windows varies in size, length, height, number of windows, and method of operation. The number of windows

range from five to nine with the number of lights ranging from four to nine. Three modes of operation are exhibited. These consist of fixed in place, alternating fixed and sliding sashes that move sideways, and the double-hung sash. In each case, all the individual windows were pegged together. If nails were evident in the framing they were usually cut nails with machine cut heads. For those windows that were measured, the muttons consistently measured 3\4" in width.

Variation of the Clerestories

As mentioned before, eight dwellings located in close proximity to the clerestories have characteristics that indicate their construction may have been influenced by the clerestories, or vice versa. These structures are identified on the map on the back page and photographs have been included for illustration (see inventory); however, time restraints did not allow for further analysis. The Warren's Crossroads House (90-36) in Surry County and the Faison Farm (90-72) in Surry County are variations of the clerestory dormer. The other six resemble the clerestory dwellings in that the second story is framed like a clerestory and the side profile is identical (Figure 1). The difference for both types of variations is the absence of contiguous windows.

Possible Origins of the Southeast Virginia Clerestory

The definition and the approach to the study of vernacular architecture always raises interesting questions. In general terms, vernacular architecture can be described as those structures and buildings built by the common man for the common man for the purpose of accommodating the perceived needs and functions of its occupant with limitations defined by the availability of local materials and skilled artisans. How then do the mid-nineteenth century clerestories of southeastern Virginia fit into this framework?

Their modest size combined with their inland locations within each county signifies that these were the dwellings of the middling farmer as opposed the river plantation elite. The distinctiveness of the physical appearance of the clerestories, the compactness of location in the region, combined with the moderate level of craftsmanship all suggest these to be the work of one builder or perhaps two working in conjunction. Given that no two are identical, the clerestory builder or builders may have introduced the concept to clients and then allowed them define dimensions, number of windows, and mode of operation. It was not uncommon for an artisan or carpenter to employ personal detailing in their work, leaving behind a "trademark" that identifies them. Normally it is a bit more subtle, such as particular paint graining techniques or a variation in

woodwork.

A look at a recent comprehensive study of traditional building practices in North Carolina may offer some support to the idea that only one or two builders were involved with clerestory construction in Virginia. With specific reference to the habits of the rural builder, Catherine Bishir states "The rural setting also required the country workman to be mobile.even the most stable rural artisan operated in a pattern of circular mobility. North Carolina examples of this period (1730-1830) suggest that builders commonly worked over a range of two or three counties around a home base, with occasional ventures to distant communities if a big project appeared" (5). Perhaps the clerestory builder resided in central Isle of Wight County and his one "big project" was the larger and grander Beale House in southern Southampton County.

Use, benefit, and function always come to mind when questioning why a structure was built the way it was. Dell Upton suggests that the clerestory construction represents an intermediate step between a half story with dormer windows and a full second story (6). This would certainly seem true when referring to the one-story dwellings that were very intentionally converted to a half story by the addition of the clerestory dormer. Resulting in maximum light capacity and full head room, the clerestory dormer modification transformed a one-story dwelling to a one-and-

a-half story dwelling that had all the benefits of a full second story. For those who may not have the means or the skills to build a full second story, clerestory dormer construction offered an interesting solution to dwelling expansion. It is interesting that, for the most part, the clerestory dormers were not original. It may be that the clerestory house was introduced first and it influenced builders or property owners to make a similar type of alteration to existing buildings in an attempt to achieve the same results.

The largest question remains, where did it come from and what are its influences? Clerestories are not unfamiliar on the American landscape; however, they postdate the Virginia clerestory dwellings by fifty or sixty years. Built with massed produced parts, the Craftsman dwellings of the early twentieth century often incorporate a dormer that is similar to the clerestory dormer. buildings and train sheds from the early twentieth century also have large clerestories. These later adaptations were obviously not influenced by the small collection of clerestories in southeast Virginia, instead they were modeled after a specific early nineteenth century industrial structure: the New England cotton mill. Comprehensive analysis may demonstrate that the mid-nineteenth century clerestories in Virginia were the first direct offshoot of this structural form.


The trapdoor monitor and the clerestory were first introduced in this country in the new cotton textile mills in southern New England in the late eighteenth century.

Samuel Slate, an Englishman, brought his knowledge of english textile technology to America in 1789. He built his first mill in Pawtucket, Rhode Island in 1793 (7). The mill was a simple rectangular frame structure, similar in appearance to the common grist mill with the exception of a new curious feature: the trapdoor or eyebrow monitor (Figure 7). Along with his expertise in cotton manufacture Slater brought with him his knowledge of cotton mill construction. The cotton mills of southern New England represented this country's entrance into industry and the mill structures themselves set the precedent for the factory architecture for the next century (8).

The buildings were designed specifically to hold long rows of machines. Typical features required by each manufacturer included a rectangular edifice, long and narrow, multi-story, numerous windows, and a simple unbroken interior plan (9). In almost every instance, the attic space was lit by a trapdoor monitor. As the industry grew and the mills became larger, they were often constructed of stone as opposed to wood and the trapdoor monitor eventually gave way to the full clerestory (Figure 8). The full clerestory allowed for maximum light and was described as creating "an intriguing silhouette" (10). It was

Samuel Slater Mill, Pawtucket, Rhode Island

Source: <u>Early American Mills</u> by Martha and Murray Zimiles




The Old Slater Mill, Pawtucket Rhode Island -

Figure 8

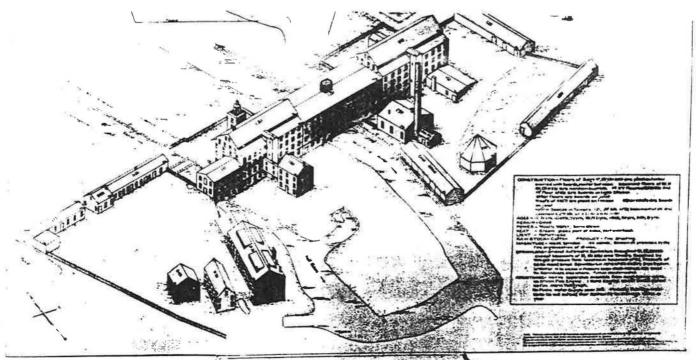
Davisville cotton mill, Rhode Island, 1848

Source: Early American Mills by Martha and Murray Zimiles



Uxbridge Cotton Mills, Massachusetts, 1825-1829

Source: Early American Mills by Martha and Murray Zimiles



UXBRIDGE COTTON MILLS
No. Uxbridge Mass

acknowledged that the space was not as wide as the floors below; however, for the purposes of textile production it was more usable. The Carolina Mill in Rhode Island utilized both the clerestory and the trapdoor monitor (Figure 9).


Another particularly interesting example was the Phoenix Mill, also in Rhode Island, which had a double clerestory monitor. Martha and Murry Zimiles state the clerestory "became one of the outstanding features of mills from the first half of the nineteenth century"(11).

England. This number continued to grow throughout the nineteenth century as New England became the center of American textile manufactory. By 1830, New England was second to Great Britain in textile manufacturing (12). Mill architecture never became excessive in its employment of stylistic features of the century except in the detailing on the central tower which held the stairs. Most mills were designed by engineers, not architects and function was the driving force behind the form. Although interesting in appearance, the clerestory was not designed for aesthetic reasons. When turbine power was introduced after 1850 the mill structures became even larger and the clerestory feature was dropped for a flat roof.

Cotton textile mill companies often built company housing for its employees. Probably also designed by mill engineers, most mill worker housing was one to one-and-a-

Carolina mill, Rhode Island, 1841

Source: Early American Mills by Martha and Murray Zimiles



Carolina mill, Carolina, Rhode Island. This small mill from 1841 uses combined materials wood and stone. One curious feature is the combination clerestory and trap-door monitor. The building now is almost collapsed.

Photo Courtesy Joseph McCarthy for the Nickenson Confidentianal Confession in Statement, Kinger, A. Paris: Ll. 1889 half-stories with a side entrance and a small trapdoor monitor to light the attic (13). Research to date has indicated that the remaining examples of mill housing in New England and the examples in Virginia may be the only dwellings in the United States that have clerestory dormers.

The height of construction of the cotton clerestory mills of New England coincides with the period of clerestory construction in Virginia. Figure 10 illustrates the major mills for the period and the type of clerestory construction employed. This period also coincides with what may be the direct link between New England and southeastern Virginia: cotton.

Simply stated, the southern states grew cotton and New England manufactured cotton. The majority of the cotton was grown in North Carolina and states further south; however, by 1839 cotton was grown in fifty-nine counties in Virginia (14). Most of these counties were east of the Blue Ridge with the largest production coming out of the southeastern counties. More specifically, in 1839 the largest production came out of Southampton County, Surry County, Greensville County, and Nansemond County (City of Suffolk) (15). Figure 11 more clearly illustrates the concentration of cotton production in Virginia from 1820 to 1850. Note that none of the Virginia clerestory dwellings pre-date or post-date the cotton production years of this region.

The southern states grew the cotton because they had

Figure 10.

Examples of major cotton mills in New England that utilized clerestory construction

Source: Early American Mills by Martha and Murray Zimiles

Name	Location	Date	Construction	Type of clerestory
Slater Mill	Rhode Island	c.1793	wood frame	trapdoor monitor
Freeman Company	Massachusetts	?	stone	clerestory
Carolina Mill	Rhode Island	1841	stone	both
Davisville Mill	Rhode Island	1848	wood frame	clerestory
Crown & Eagle	Massachusetts	1825	stone	both
Quidnick Mill	Rhode Island	1848	?	clerestory
Governor Harris Mill	Rhode Island	1851	stone	clerestory
Hampton Mill	Rhode Island	?	stone	double clerestory
New York Mills	New York	?	?	clerestory
Northbridge Mill	Massachusetts	1831	?	clerestory

Figure 11 Cotton Production in the South, 1820-1850

Source: Atlas of Antebellum Southern Agriculture, by Sam Bowers Hilliard. 1984

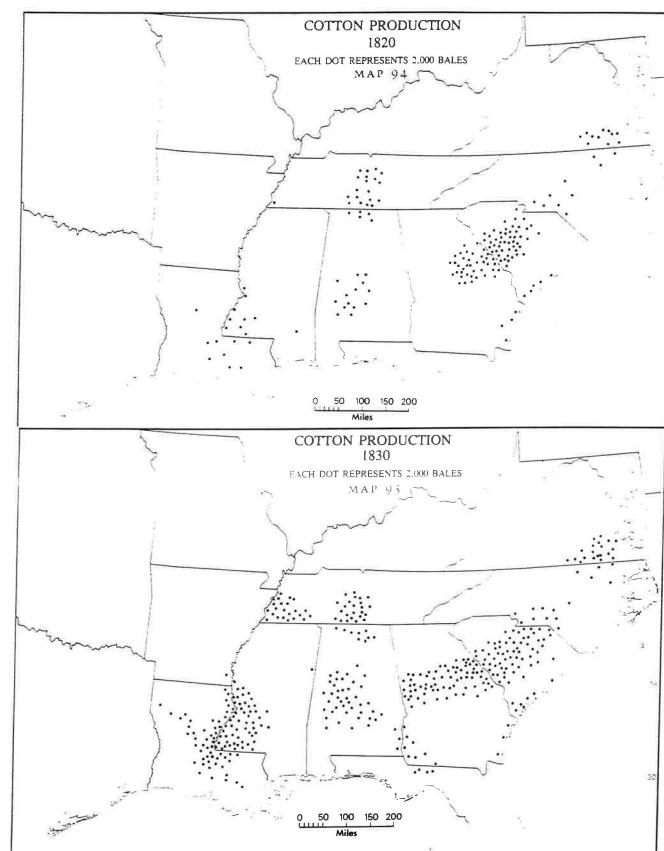
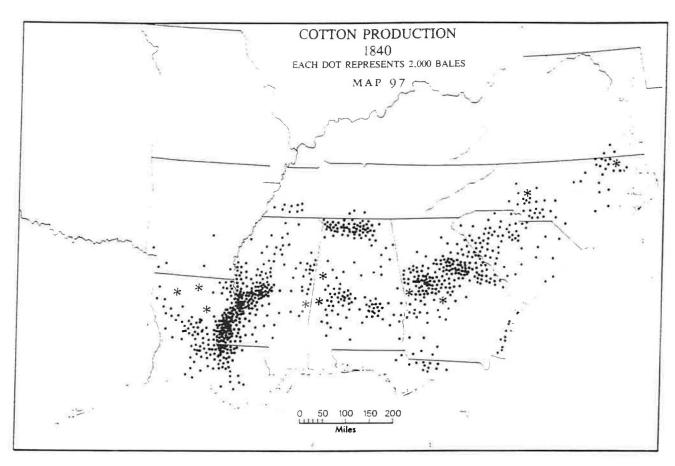
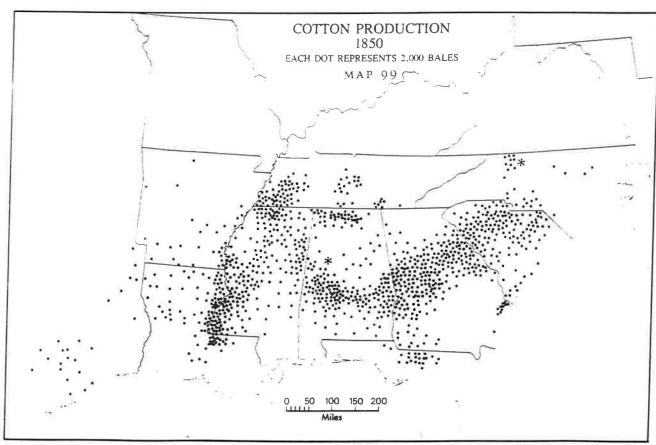


Figure 11 (continued)





the labor to do it. Southern labor consisted primarily of slave labor which was not considered effective in large scale manufacturing of goods. Skilled immigrant labor avoided the southern states because they could not compete with slave labor, therefore, settling in New England and providing the mills with labor (16). The majority of the raw cotton was shipped to New England and Great Britain. After the War of 1812 began, cotton was shipped exclusively to New England which launched the large-scale construction of cotton textile mills (17). The north and south continued this dependent relationship until the beginning of the Civil War. The sudden loss of its raw material caused many New England mills to close which resulted in massive unemployment. The south, by loss of its market experienced similar types of negative economic effects.

There is a clear connection between southeastern

Virginia and New England during the early and mid-nineteenth
century. Did a builder from this region of Virginia have an
opportunity to visit New England and become interested in
the new types of industrial architecture? Or did a builder
or engineer from New England, skilled in clerestory
construction settle in one of the four counties in Virginia?
Many of these questions can probably be answered if further
research identifies a builder or builders. Until then one
can continue to admire the architectural distinctiveness of
the clerestories; and speculate on the motivations and

influences on the builders of clerestory dwellings in southeastern Virginia in the first half of the nineteenth century.

ENDNOTES

- 1. Clerestory, clearstory 1. An upper zone of wall pierced with windows that admit light to the center of a lofty room. 2. A window so placed. <u>Illustrated Dictionary of Historic Architecture</u>. ed. Cyril M. Harris. (New York: Dover Publications, 1977), 120.
- 2. Bernard L. Herman. Virginia Historic Landmarks Commission Survey Form 90-48. 1974. Department of Historic Resources Archives. Richmond, Virginia.
- 3. Upton, Dell. Field notes for archives record 90-7. 1977. Virginia Historic Landmarks Commission. Department of Historic Resources Archives. Richmond, Virginia.
- 4. Bickham, Edward and Caroline, interview with author, Chuckatuck, Virginia, 29 March 29 1992.
- 5. Catherine W. Bishir, "A Proper Good Nice and Workmanlike Manner: A Century of Traditional Building Practice, 1730-1830," in Catherine W. Bishir, et al, Architects and Builders in North Carolina: A History of the Practice of Building (Chapel Hill: The University of North Carolina Press, 1990), p. 103.
- 6. Dell Upton. National Register of Historic Places Inventory Nomination Form. Joseph Jordan House (46-82). 1979. Virginia Historic Landmarks Commission. Department of Historic Resources Archives. Richmond, Virginia.
- 7. Martha and Murry Zimiles, <u>Early American Mills</u>, (New York: Crown Publishers, Inc, 1973), p. 106.
- 8. Ibid. 106.
- 9. Ibid. 109.
- 10. Ibid. 109.
- 11. Ibid. 109.
- 12. James A. B. Scherer, Ph. D. LL. D., <u>Cotton as a World Power: A Study in the Economic Interpretation of History</u>, (New York: Frederick A. Stokes Co., 1916), p. 184.
- 13. Zimiles, Early American Mills p. 150

- 14. James L. Watkins, <u>King Cotton: A Historical and Statistical Review, 1790-1908</u>, (New York: James L. Watkins and Sons, Inc., 1908), p. 44.
- 15. Ibid. 44.
- 16. Endna Turpin, <u>Cotton</u>. (New York: American Book Company, 1924), p. 87.
- 17. Ibid. 87.

BIBLIOGRAPHY

- Bishir, Catherine W., Charlotte V. Brown, Carl R. Lounsbury, Ernest H. Wood, III. <u>Architects and Builders in North Carolina: A History of the Practice of Building</u>. Chapel Hill: The University of North Carolina Press, 1990.
- Harris, Cyril M., ed. <u>Illustrated Dictionary of Historic</u>
 <u>Architecture</u>. New York: Dover Publications, Inc.,
 1977.
- Hilliard, Sam Bowers. <u>Atlas of Antebellum Southern</u>
 <u>Agriculture</u>. Baton Rouge and London: Louisiana State
 University Press, 1984.
- Isle of Wight County deeds, plats and land books. Clerk of the Circuit Court. Isle of Wight, Virginia. Virginia State Library. Richmond, Virginia. 1820-1992.
- King, Helen Haverty. Historic Isle of Wight. N.p., 1983.
- Kocher, A. Lawrence and Howard Dearstyne. Shadows in Silver:

 A Record of Virginia, 1850-1900 in Contemporary

 Photographs taken by George and Huestis Cook with

 Additions from the Cook Collection. New York: Charles
 Scribner's Sons, 1954.
- Kornwolf, James D. <u>Guide to the Buildings of Surry and the American Revolution</u>. The Surry County Bicentennial Committee, 1976.
- Robinson, William F. <u>Abandoned New England: Its Hidden Ruins and Where to Find Them</u>. Boston: New York Graphic Society, 1976.
- Scherer, James A. B., Ph. D. LL. D. <u>Cotton as a World Power:</u>

 <u>A Study in the Economic Interpretation of History</u>. New York: Frederick A. Stokes Co., 1916.
- Surry County Deeds, plats, and land books. Clerk of the Circuit Court. Surry, Virginia. Virginia State Library. Richmond, Virginia. 1820-1992.
- Turpin, Endna. Cotton. New York: American Book Company, 1924.
- Upton, Dell. Telephone conversation with author, 17 March 1992.

- Upton, Dell and John Michael Vlach. <u>Common Places: Readings</u>
 <u>in American Vernacular Architecture</u>. Athens and
 London: The University of Georgia Press, 1986.
- Watkins, James L. <u>King Cotton: A Historical and Statistical Review, 1790-1908</u>. New York: James L. Watkins and Sons, Inc., 1908.
- Zimiles, Martha and Murry. <u>Early American Mills</u>. New York: Crown Publishers, Inc., 1973.

INVENTORY OF CLERESTORY DWELLINGS IN SOUTHEAST VIRGINIA MAY, 1992

ELMSHADE (90-7)

Type:

Clerestory Dormer House Route 10, Cabin Point, Surry County c. 1820 Location:


Date: Condition: Good USGS Quad:

Savage 18/319580/4117140 UTM:



West facade





ELMSHADE (90-7)

(Continued)



South facade

FLOODS (90-10)

Type: Location: Date:

Clerestory Dormer House Route 610, Surry County c. 1810, Dormer - c.1820

Condition: USGS Quad: Very Poor Claremont

UTM:

18/330740/4117690



South facade

Second floor Interior


Note: wall intersecting clerestory window



FLOODS (90-10)

(Continued)

Second floor Interior Stair hall Wall intersecting clerestory window





Fixed window, now removed Note: pegged construction

SEWARD FARM (90-5)

Type:

Location:

Clerestory House Route 10, Surry County C. 1850

Date:

Condition:

Good


USGS Quad:

UTM:

Runnymeade 18/336370/4109740



East facade



HOUSE (90-48)

Type: Location:

Date:

Condition: USGS Quad:


UTM:

Clerestory Dormer House Route 618, Surry County ?, Dormer - c.1840

Demolished

Dendron

18/331790/4109680



Northwest facade Photograph: B. Herman, 1973, VHLC

JORDAN FARM (46-82)

Type:

Clerestory Dormer House Route 683, Isle of Wight County C. 1795, Dormer - c. 1820-1840 Location: Date:


Condition: Good USGS Quad: Raynor

18/342460/4093090 UTM:

North facade



Clerestory Dormer detail



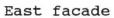
ATKINSON-WELLS HOUSE (46-108)

Clerestory Dormer House Route 681, Isle of Wight County Type: Location:

C. 1795, Dormer - c. 1842 Date:

Condition: Good USGS Quad:

Raynor 18/343840/4094040 UTM:






Clerestory Dormer detail




ATKINSON-WELLS HOUSE (46-108)

(Continued)



Second floor interior



Southwest facade

HEARN HOUSE (46-13)

Type: Location: Clerestory Dormer House Route 258, Isle of Wight County

Date: c.1840 Condition: Fair

USGS Quad: Smithfield

UTM: 18/353370/4093020



West facade Note: Clerestory windows covered

CARROLL'S SHOP (46-3)

Type:

Location:

Clerestory Dormer House Route 665, Isle of Wight County

Date:

c.1830 Good

Condition: USGS Quad:

Benn's Church

UTM:

18/361000/4089900




West facade



Northwest facade

CARROLL'S SHOP (46-3)

(Continued)



Clerestory dormer detail

JOHN EDWARD'S HOUSE (46-107)

Type:

Clerestory House Route 652, Isle of Wight County Location:


c.1837 Date: Condition: Good

USGS Quad: Smithfield

UTM: 18/348060/4087170



North facade



South facade

JOHN EDWARD'S HOUSE (46-107)

(Continued)



East facade

WILSON (ELMWOOD) (46-52)


Type: Location: Clerestory House Route 258, Isle of Wight County

Date: c.1830 Condition: Good

USGS Quad: Smithfield

UTM: 18/349640/4087040

West facade



Clerestory detail



JOYNER-JORDAN HOUSE (46-15)

Clerestory Dormer House Type:


Location:

Route 637, Isle of Wight County c.1770, Clerestory Addition - c. 1839 Date:


Condition: Good USGS Quad: Windsor

UTM: 18/350780/4079490

West facade Photograph: Gary M. Williams 1968, VHLC



Clerestory Dormer Detail Photograph: Gary M. Williams 1968, VHLC



PERCY-PITT HOUSE (133-34)

Type: Clerestory House with Clerestory Dormers on

Route 10/32, Suffolk c.1842 Location:

Date: Condition:

Excellent USGS Quad: Chuckatuck

18/358720/4081880 UTM:



East facade



West facade

ELEY HOUSE (46-11)

Type:

Location:


Date: Condition: Clerestory Dormer House Route 607, Isle of Wight County c.1736, Clerestory Addition - c. 1830

USGS Quad:

Demolished Windsor

UTM:

18/347980/4072560



Photograph: Calder Loth 1969, VHLC



Photograph: Calder Loth 1969, VHLC

BEALE HOUSE (87-102)

Type:

Location:

Clerestory House Route 684, Sunbeam, Southampton County

Date: Condition: c.1820 Very Good Sunbeam

USGS Quad: UTM:

18/318730/4050960

Southwest facade



Southeast facade

BEALE HOUSE (87-102)

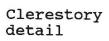
(Continued)




South facade


BEALE HOUSE (87-102)


(Continued)






Interior Clerestory





Warrens' Crossroads House (90-36), Surry County, Rt. 10

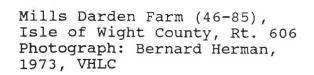



Faison Farm (90-72), Surry County, Route 31

CLERESTORY VARIATIONS



Bill Sykes House (46-75), Isle of Wight County, Rt. 620 Photograph: Ed Chappell, 1975, VHLC







Cedar Acres (46-4), Isle of Wight County, Rt. 644 Photograph: Gary Williams, 1968, VHLC



Seeds House (46-21), Isle of Wight County, Rt. 644 Photograph: Gary Williams, 1968, VHLC

CLERESTORY VARIATIONS



Spady House (46-133-35), Suffolk, Route 10/32



Holmes School (87-28), Southampton County, Rt. 635